Z-2023-10700032

Property Address: 122 Annie Street

Legal Description: Lot 11-13, Block 7, NCB 2800

From: "R-4 AHOD" Residential Single-Family Airport Hazard Overlay

District

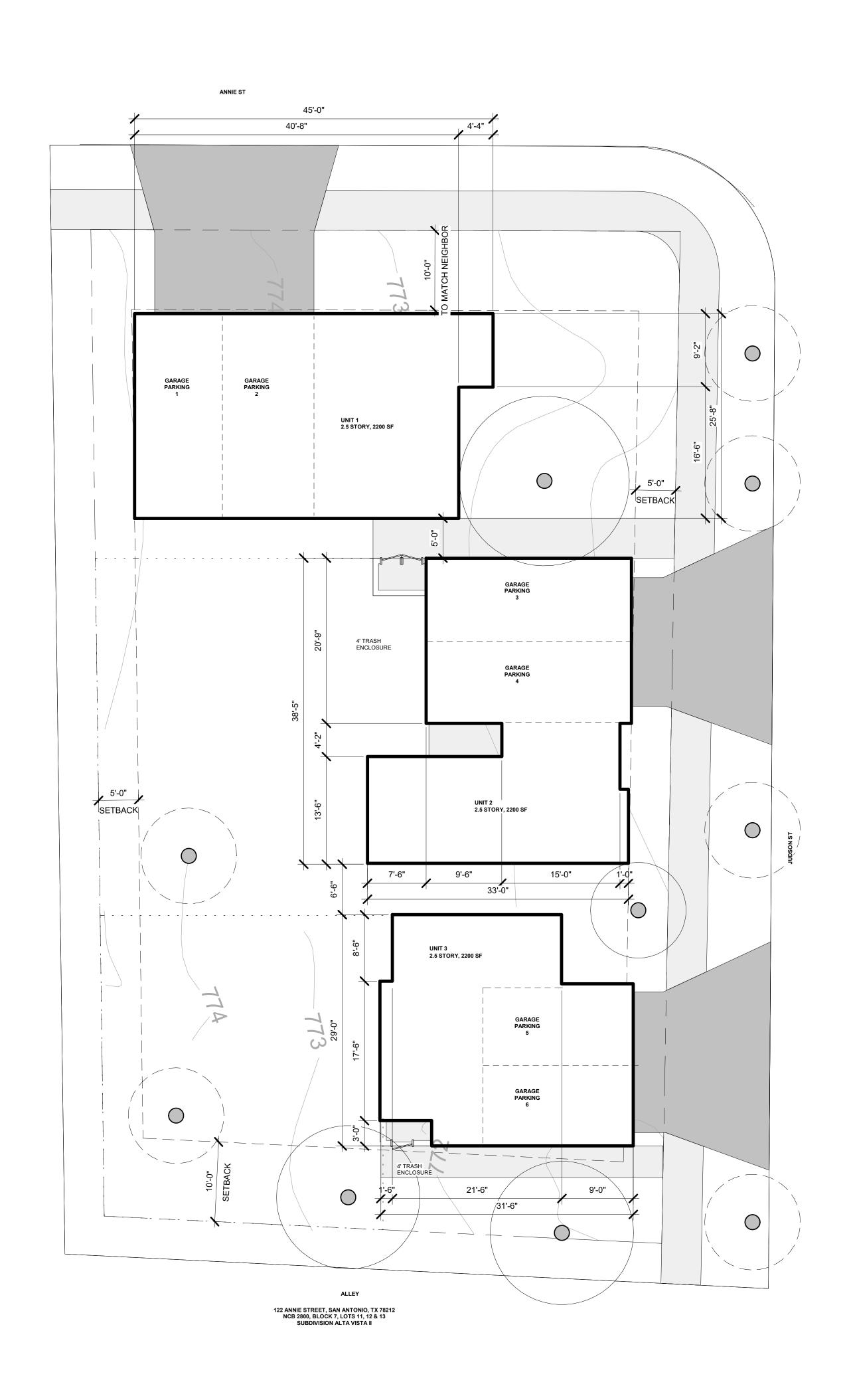
To: "IDZ-2 AHOD" Medium Intensity Infill Development Zone Airport Hazard Overlay District with uses permitted for 3 dwelling units

Structure Height: 2.5 stories/35'

Notes:

- Open Space Acreage: None (0)

- Excepting building setbacks, the distances and dimensions provided in this IDZ plan may slightly increase or decrease pending final site design. 5' IDZ perimeter buffer maintained
- Fencing: Proposed Location of fencing as shown on this site plan. Height and materials of any fencing will be in accordance with the UDC.



FIRST FLOOR PLAN - OVERALL

KEYNOTES

LEGEND

CONCRETE DRIVEWAY


EXISTING TREE TO REMAIN


METRICS

832-689-3244 Mobile

CAVAZOS







ARCHITECTURAL SITE

A1.01

